


Area Planning Sub-Committee

19/02753/FULM and 19/02754/LBC Barnitts, 28A Colliergate

DLA ARCHITECTURE

rw.dia-architecture.co.uk ss.s.Pauls Sired. T 10113 887 3100 III Info@da.erchizeture.co.uk	
DIRECT BARNITTS, COLLIERGATE YORK	но 2016-221/0806
LOCATION PLAN (PLANNING REDLINE)	DATE 29/10/19
NLE 1:500 REWISHON B REWIEWED BY OTHERS	S BY OTHERS
14/11/19 WB SS	
DUNE BOUNDARY UPDATED O9/12/19 WB SS	For Planning
OR AMENDMENT TO RED INNE BOUNDARY	»\ \\ \ \ / //
REFLECT BOSST GA PLANS	
	X 1, 3, X
S. A. S.	
< <i>1:11</i>	
rano f	
**** X(*** \	\wedge
(//////////////////////////////////////	\ \\\\\\\\\\\\\\\\\\\\\\\\\\\\\\\\\\\\
\ \\\\\\\\\\\\\\\\\\\\\\\\\\\\\\\\\\\\	/
1 18	
10 10 13	
TCBs LB	
	✓ 9/
	$\rightarrow \setminus \lambda$
7/1/1	$\langle X \rangle \langle X $
7 1 1 1	\ \ \ '\\
	\wedge
1/1/1/8	
PO 1/8/1	Y / \
1/8//	
PO LIGHT NO.	/ \ /?
7/1 /18	
	~// \\ /
	/ \ (Cer
The distribution	\\ Meth
11 1/8	✓
111111111111111111111111111111111111111	< / \ \
0 20 00 10 10 10 10 10 10 10 10 10 10 10 10	FAX POST PBLE
	Ti\2016\2016-221\CAD\05-Autocad\Dwgs\0806 ORIGINAL PAPER SIZE A4

Roofscape – Source Google Earth



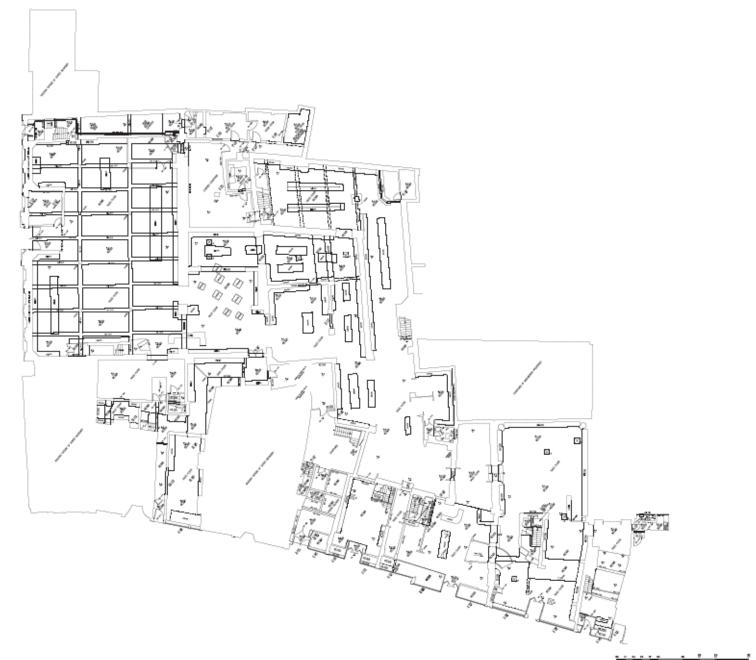


Area Planning Sub Committee Meeting - 13 October 2021



(Photo 1) Drill Hall Entrance viewed from St Andrewgate

Existing Ground Floor Plan









MOSA COLLEPGATE AND ATTACHED DRLL HILL, YORK EXETING FLOOR PLAN

1100 © AG 06-50-19 CF 98

2018-221/0812 A

then for interested

DLA DESIGN

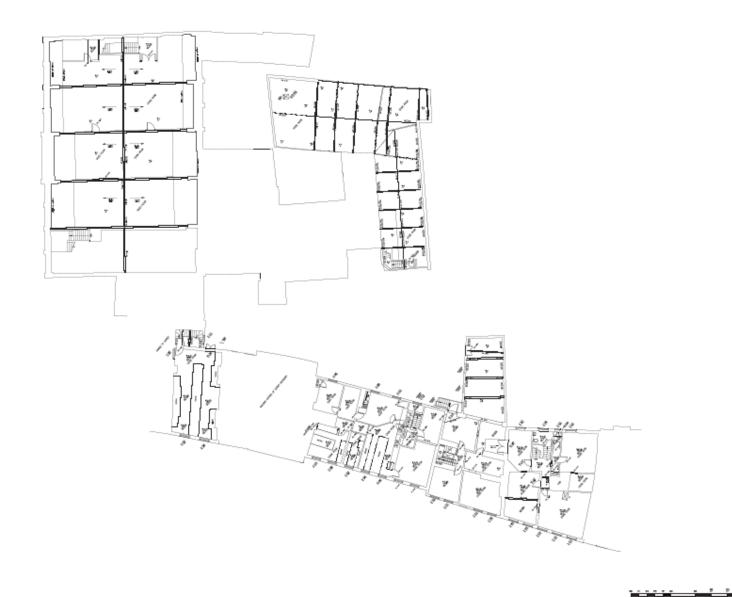
Existing First Floor Plan







Existing Second Floor Plan







24-29 COLUEROATE YORK

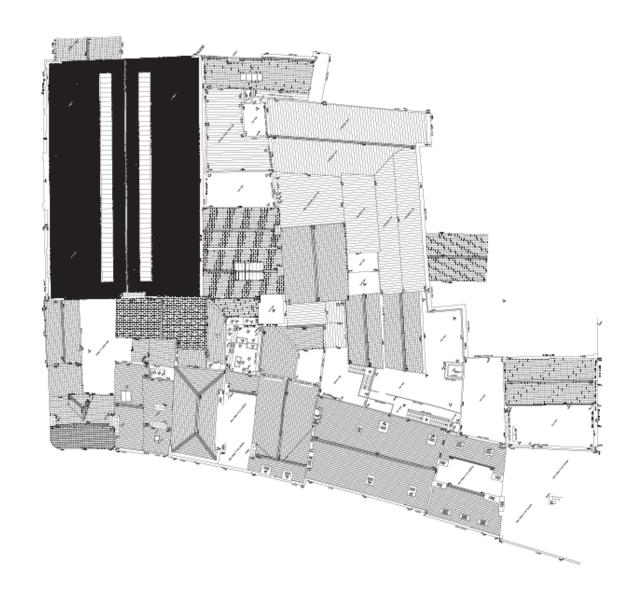
EXETING FLOOR PL SECOND 1100 PAC

2018-321/3814 A

then For information

DLA DESIGN

Existing Roof Plan







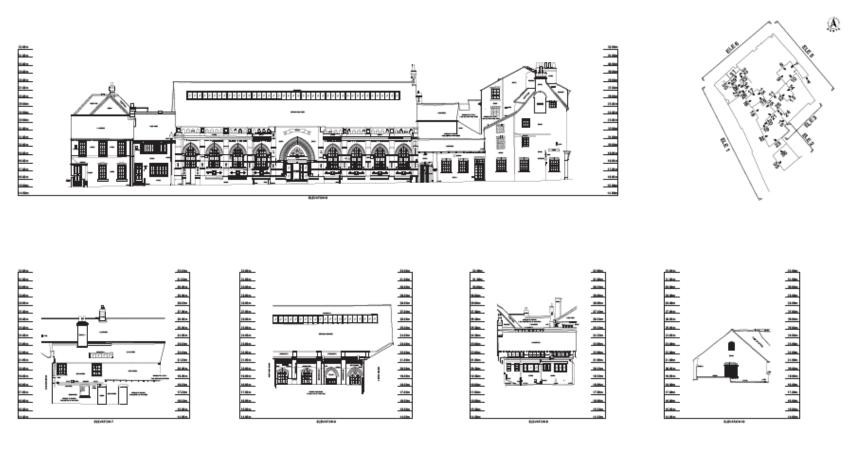
SI-SE COLLERBATE YORK BUSTING ROOF PLA

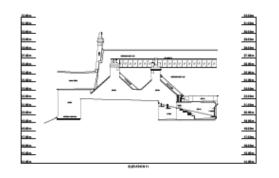
1100 GAD

CF 88


This Printers

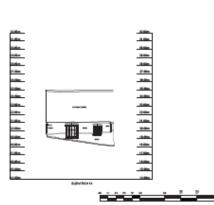
Existing Part Elevation incl St Andrewgate







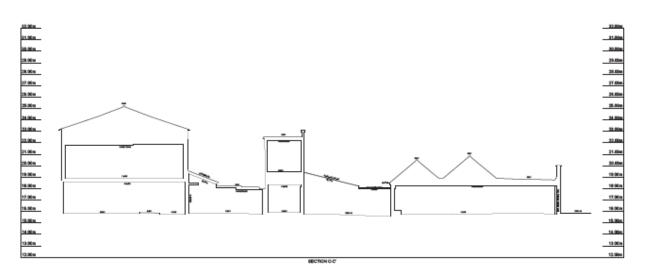


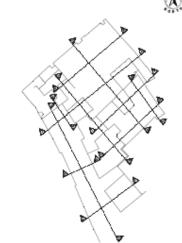


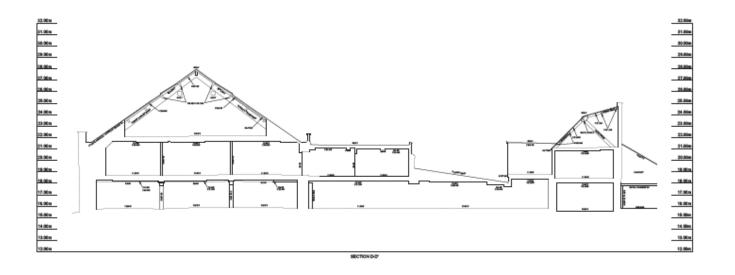




Existing Section incl section through Drill Hall









ARCHITECTURE

NO28A COLLIERGATE AND ATTACHED DRILL HALL, YORK

EXISTING SECTIONS (SHEET 2 OF 5)

1:100 • A1 11/12/19
BY OTHERS BY OTHERS

2016-221/0825

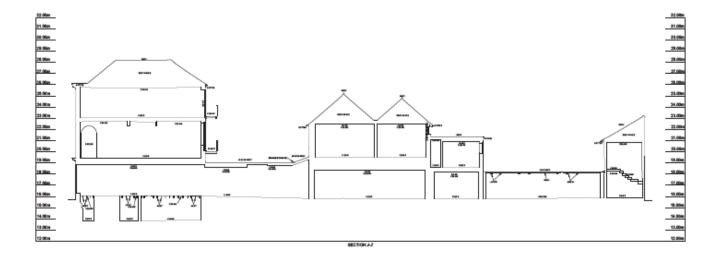
016-221/0625 -

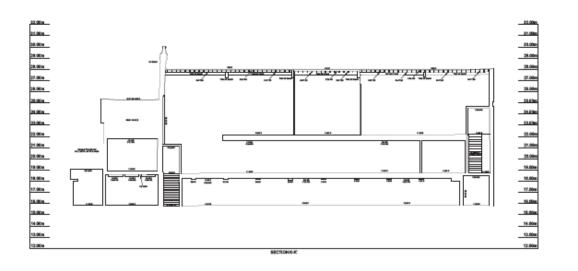
w w w w b th b

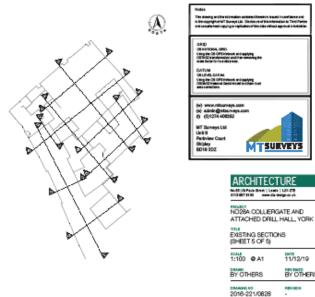


11/12/19 BY OTHERS

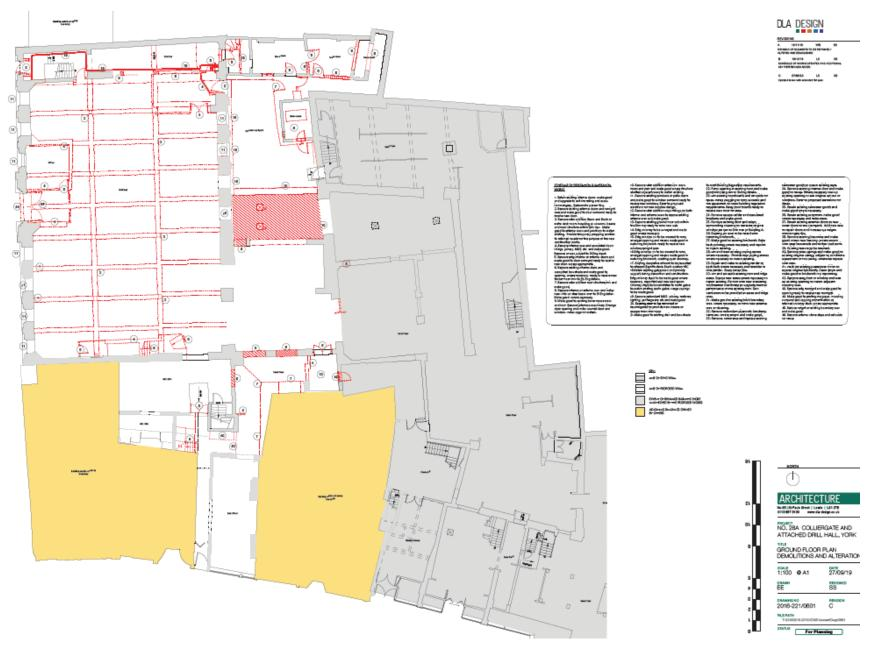
Existing Long Section through Drill Hall







Ground Floor Demolitions



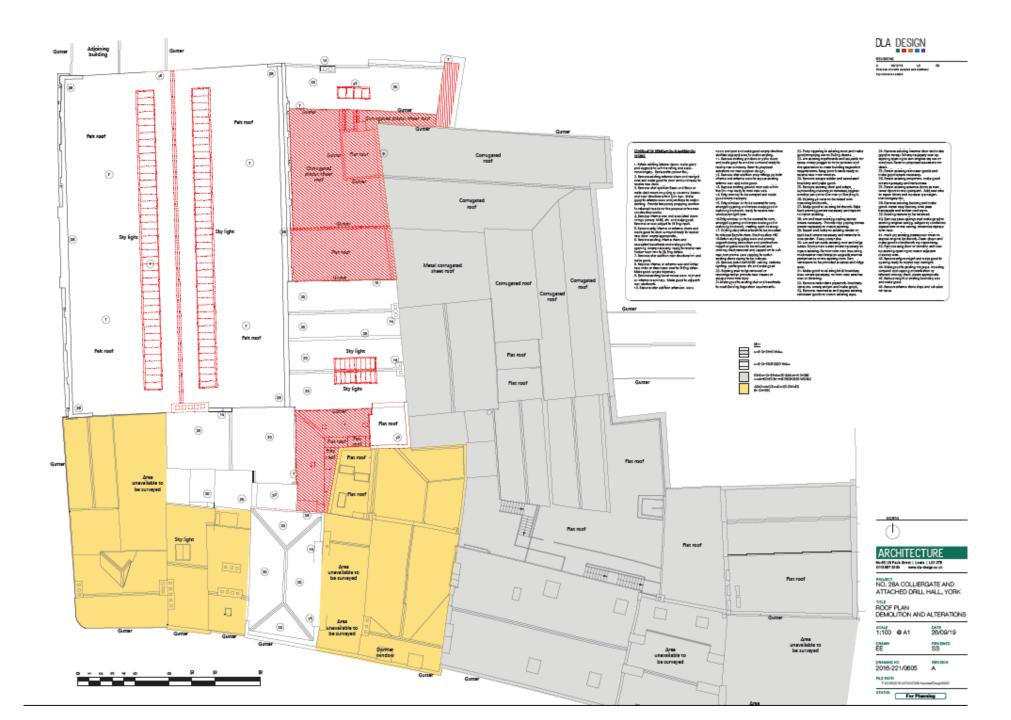
DLA DESIGN





Area Flamming Sub Committee Weeting - 15 October 2021

Roof Plan Demolitions





(Photo 2) at first floor level looking at 2nd floor mezzanine



(Photo 3) Internal view of Drill Hall South gable

Proposed Ground Floor Plan



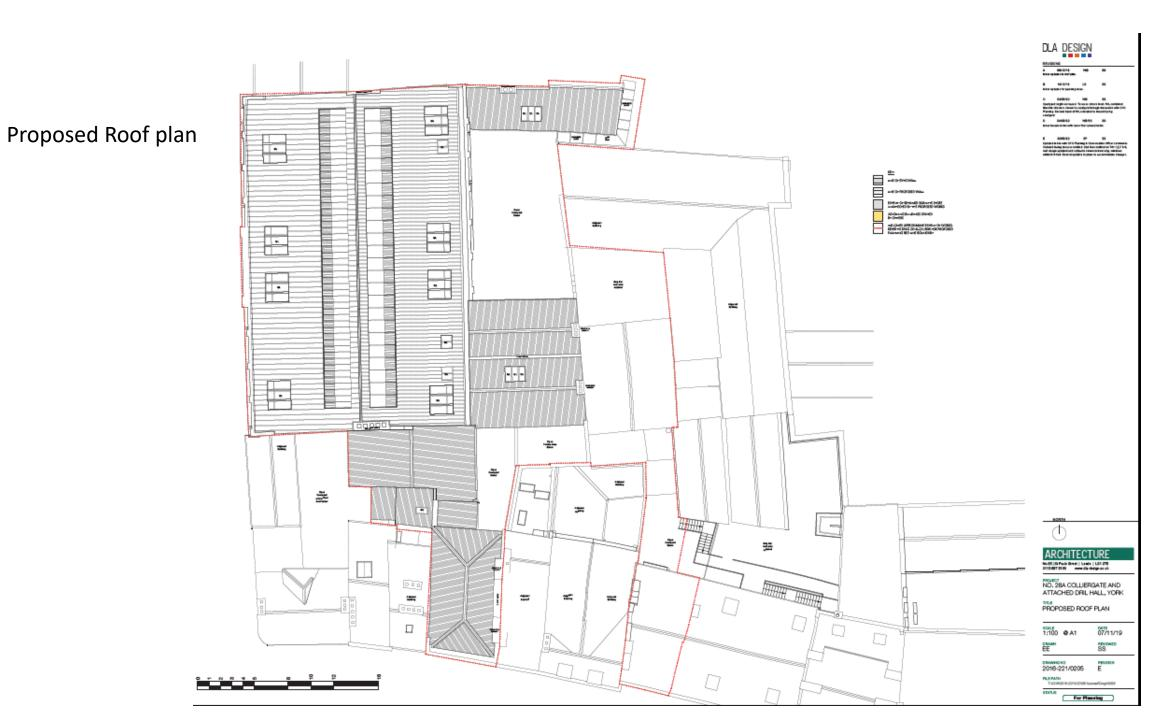
Proposed First floor Plan



DLA DESIGN

Proposed Second Floor Plan






Elevations
St Andrewgate and
Colliergate



DLA DESIGN



Proposed Drill Hall section And (rear) elevation







- Proposal Europe (Christopharin Strike Grayer and Arbeitanner)









ARCHITECTURE

NO28A COLLERGATE AND ATTACHED DRILL HALL, YORK

PROPOSED SECTIONAL ELEVATIONS (SHEET 2 OF 4)

2016-221/0211 E

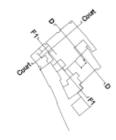
Proposed Elevations Courtyard Building and **Drill Hall Internal**







SECTIONAL ELEXATION (COURTYARG)



DLA DESIGN

ARCHITECTURE

NO 28 A COLLIERGATE AND ATTACHED DRILL HALL, YORK

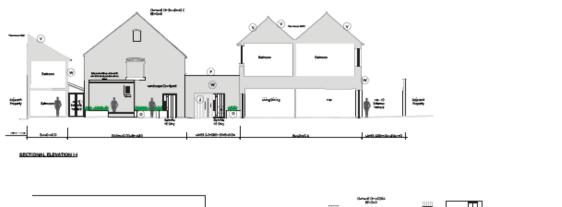
PROPOSED SECTIONAL ELEVATIONS (SHEET 3 OF 4)

2016-221/0212 C

EU/1.6 For Planning

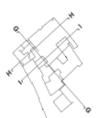
Proposed Internal Elevation of Drill Hall and rear of Colliergate buildings













NO 28 A COLLIERGATE AND ATTACHED DRILL HALL, YORK

PROPOSED SECTIONAL ELEVATIONS (SHEET 40F4)

1:100 **Q** A1

2016-221/0213 C

For Planning